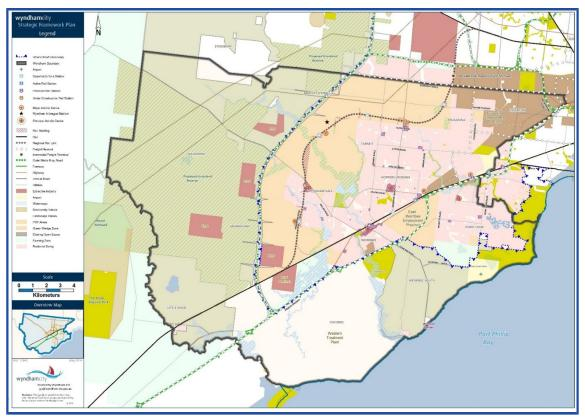
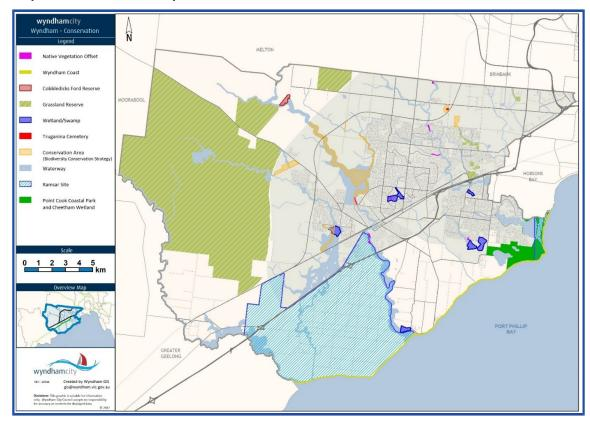
## 02.04 STRATEGIC FRAMEWORK PLAN

10/02/2022 -/--6258wyndProposed C267wyndThe plans contained in Clause 02.04 are to be read in conjunction with the strategic directions in Clause 02.03.

Map 1 - Strategic Framework Plan

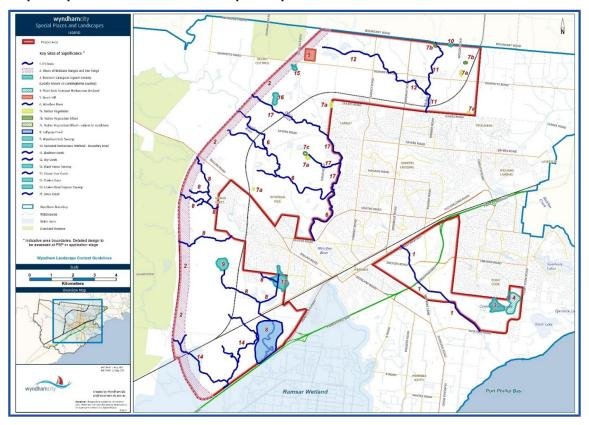


Map 2 - Conservation Map

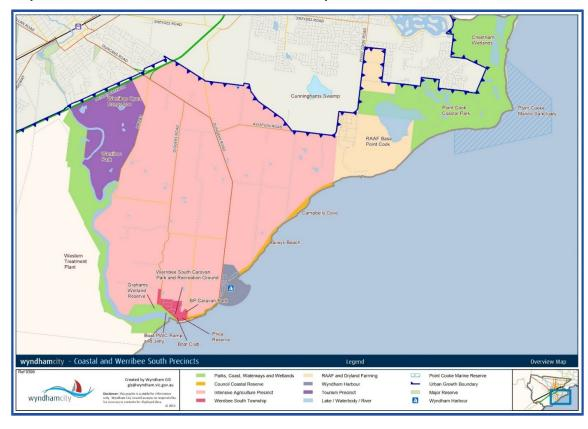


## WYNDHAM PLANNING SCHEME

Map 3 - Special Places and Landscapes Map

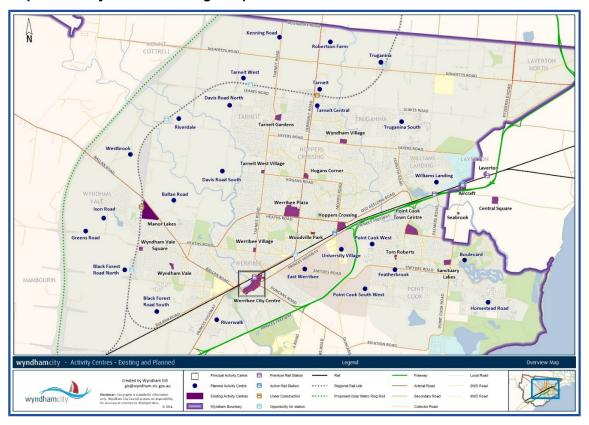


Map 4 - Coastal and Werribee South Precincts Map

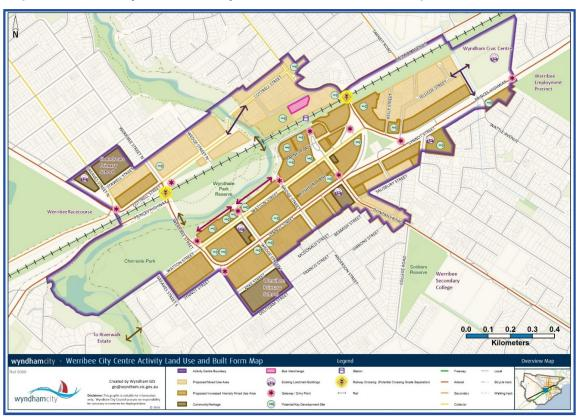


## WYNDHAM PLANNING SCHEME

Map 5 - Activity centres existing and planned



Map 6 - Werribee City Centre Activity Land Use and Built Form Map



## WYNDHAM PLANNING SCHEME

