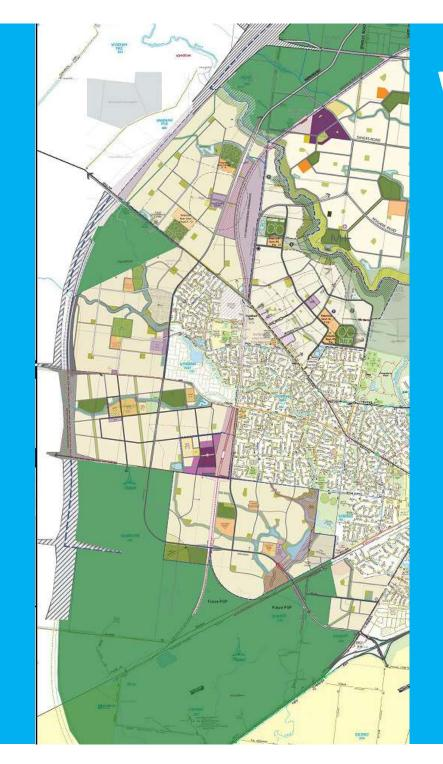


# Wyndham West DCP PIP Draft FY2019/20 24 April 2019 Landowner / Developer Presentation

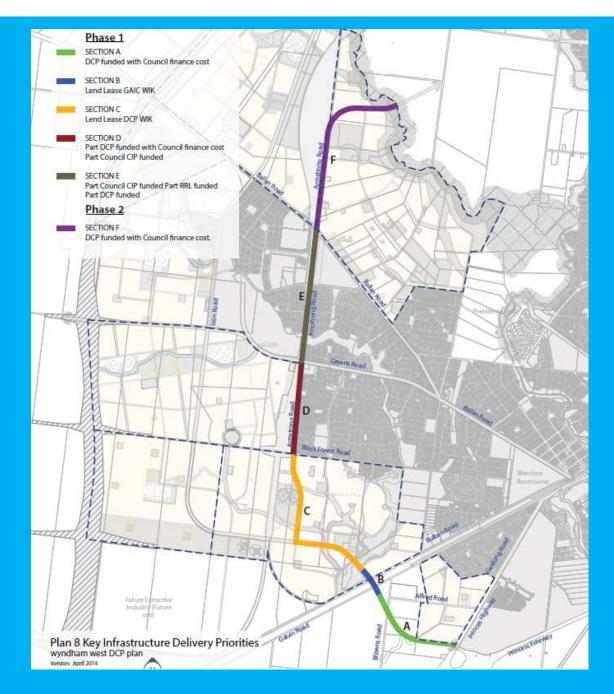


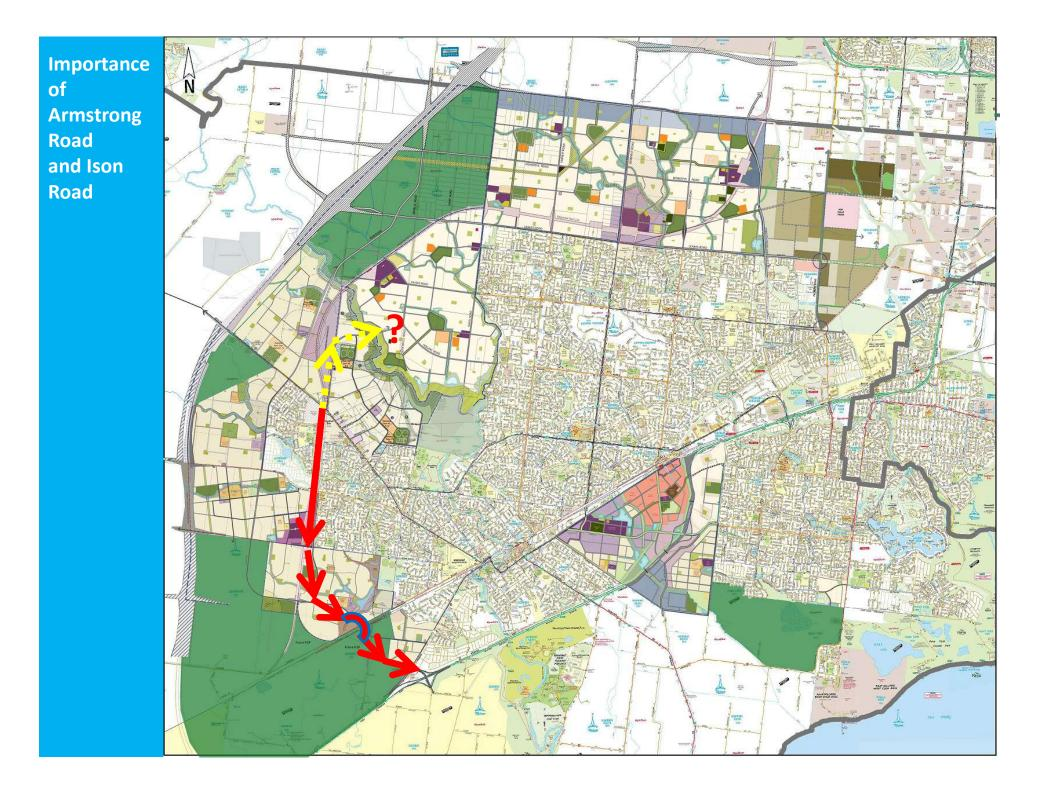
### Wyndham West DCP Area

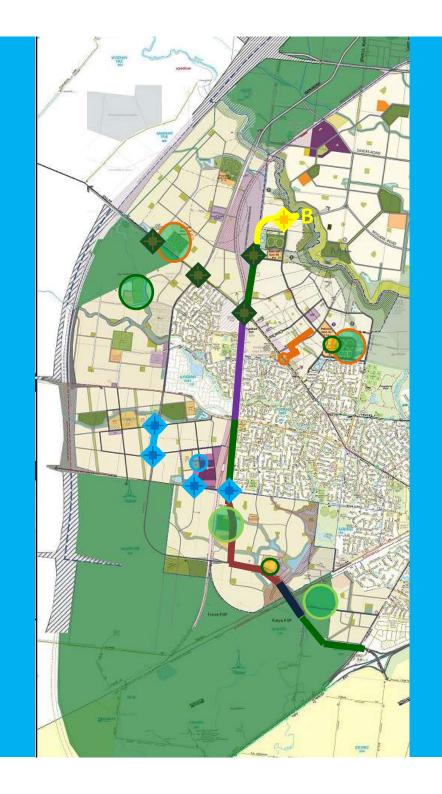


### Priority Infrastructure Identified by the Wyndham West DCP

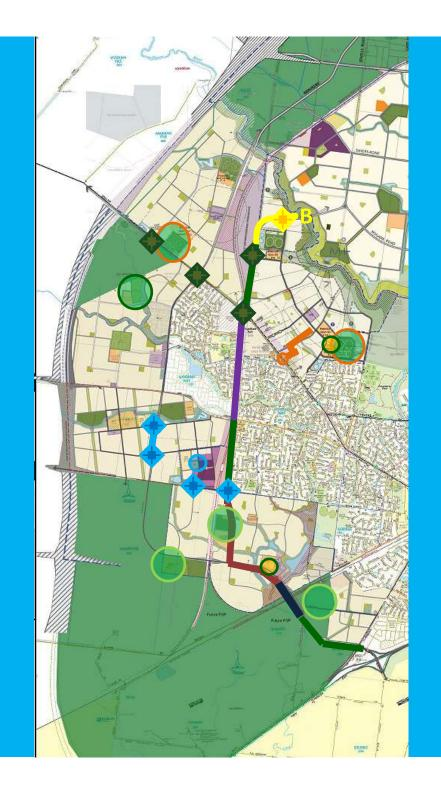
Roads, Roads, Roads







# Wyndham West DCP PIP FY 2017/18

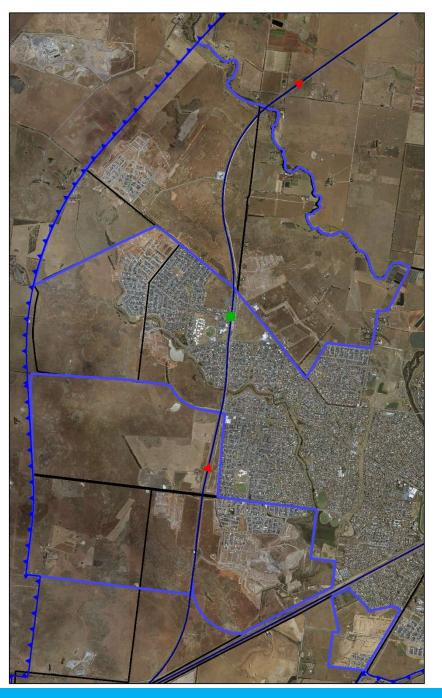



# Wyndham West DCP PIP FY 2018/19



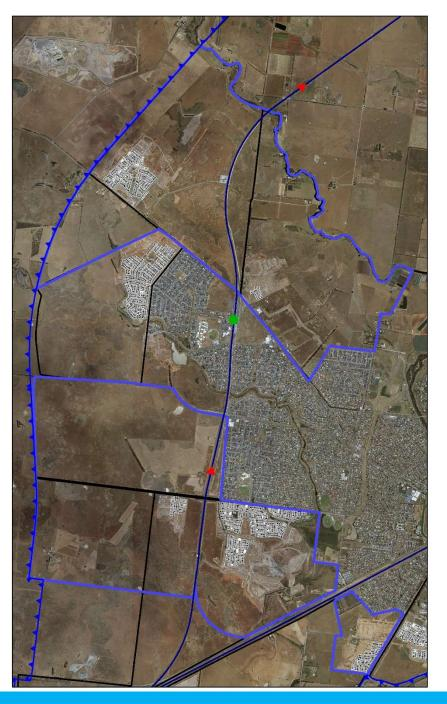
# Forecasting Residential Growth Wyndham West






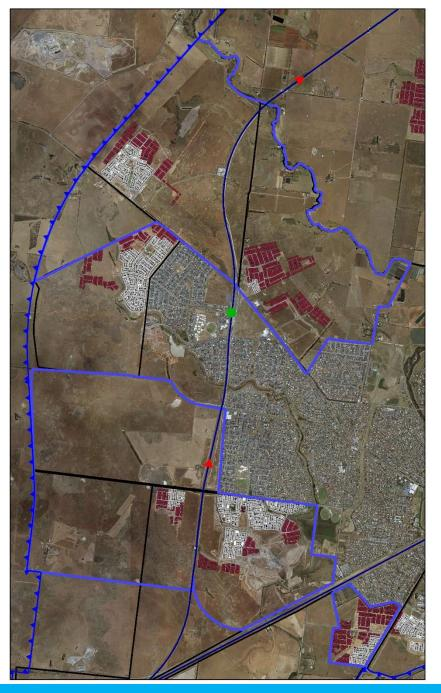


0.00 0.25 0.50 0.75 1.00 1.25 Kilometers

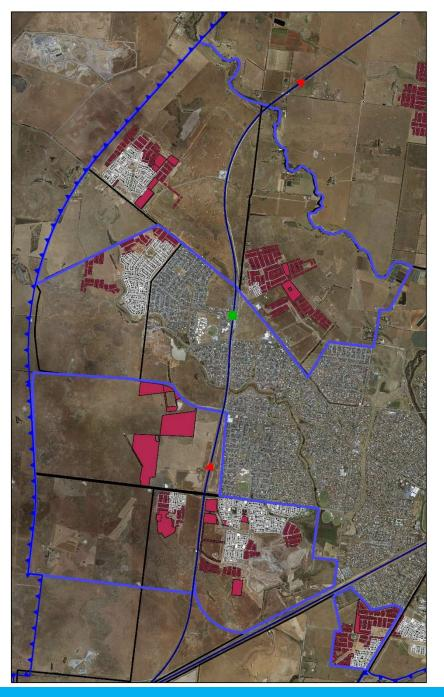




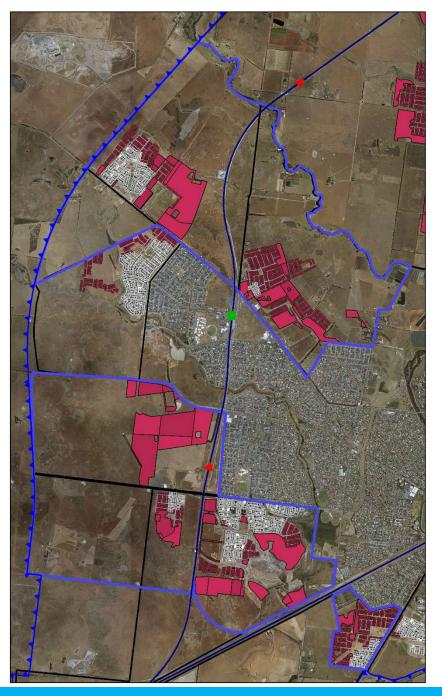
Kilometers






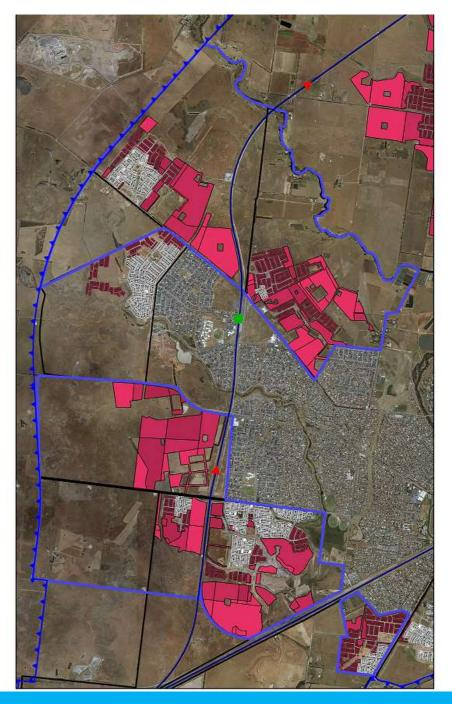






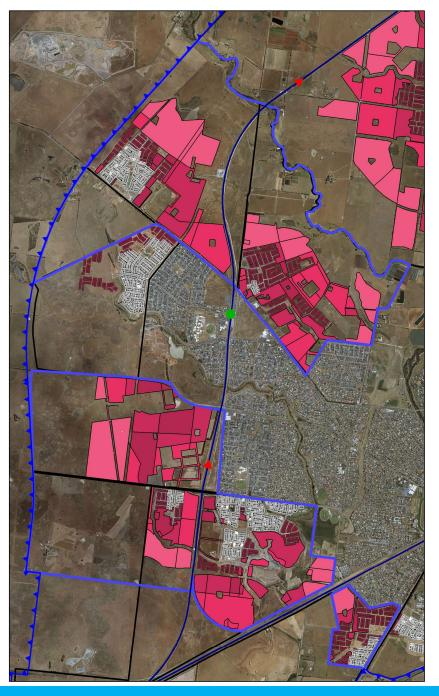



Kilometers

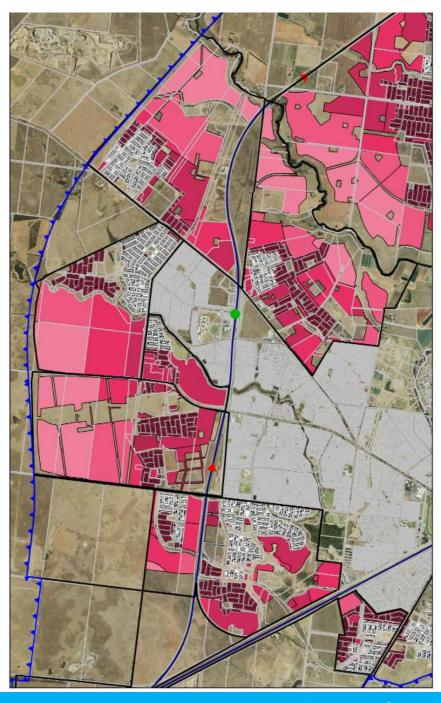




Kilometers



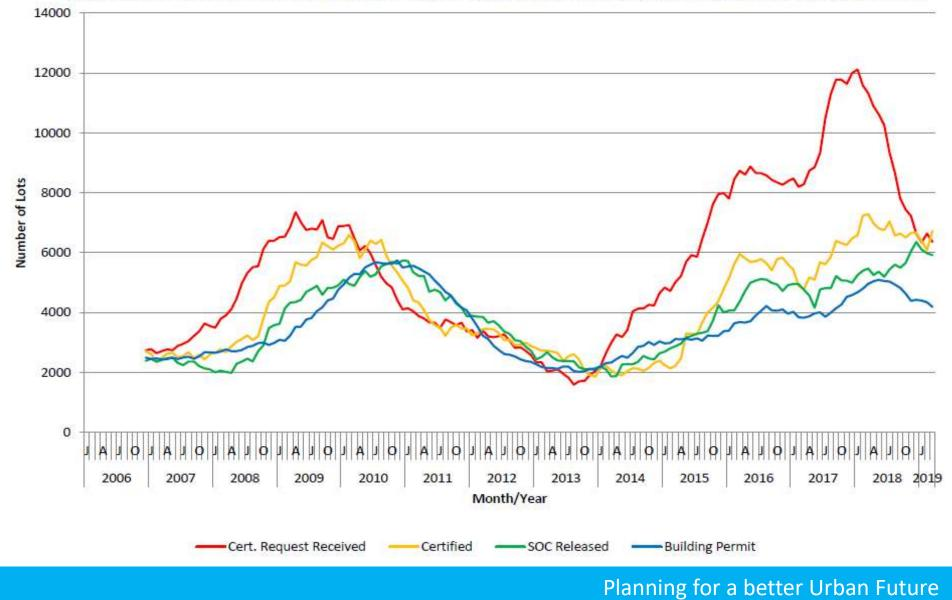


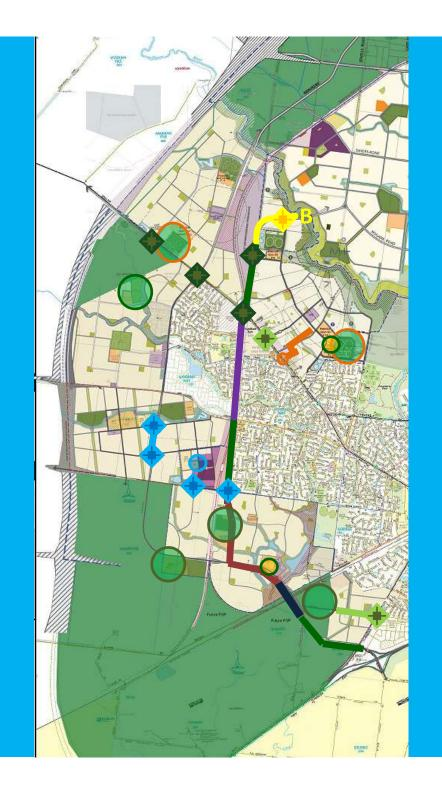


#### Number of Lots Processed - Wyndham

#### 12 Month Running Totals: December 2006 - March 2019

Source: WCC Proclaim Profiler Report and Building Permit Statistics . Note: "Lots" refers to all lots, regardless of use, Building Permits account for dwellings and units individually.





# Wyndham West Draft DCP PIP FY 2019/20



